## **4 Year Crop History**



Owner/Operator:

Address:

Address:

Phone:

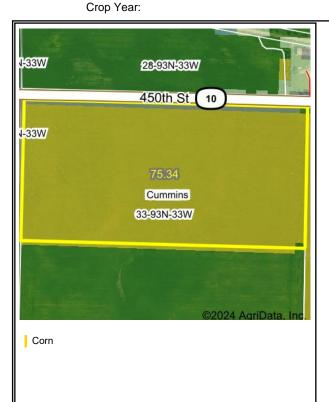
Date:

Farm Name:

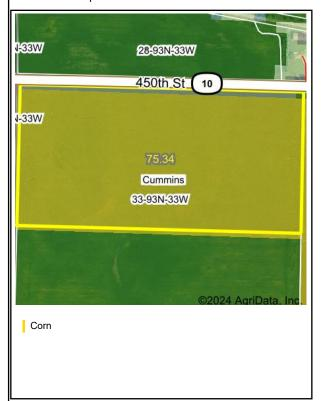
Field ID:

Acct. #:

Crop Year:



Crop Year:



28-93N-33W

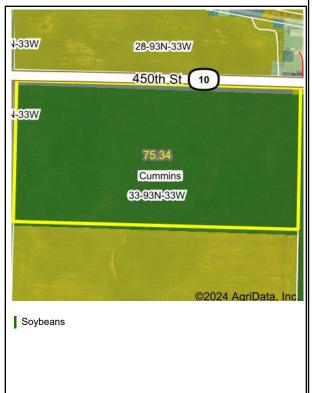
450th St 10

75.34

Cummins
33-93N-33W

©2024 AgriData, Inc.

Crop Year:



Boundary Center: 42° 49' 58.9, -94° 45' 8.58

State: IA County: Pocahontas

Legal: 33-93N-33W Twnshp: Cummins



ided by USDA National Agricultural Statistics S

